

**Event Date: Saturday, November 12, 2022** 

Dear Community Member,

The 6th annual Kaiser Permanente Half Marathon and 5K Benefiting Make-A-Wish San Diego will be happening on **Saturday, November 12, 2022, at Ski Beach in Mission Bay.** 1200 runners are expected to attend.

The half marathon and 5K will start and finish at Ski Beach and use portions of Ingraham, Crown Point Drive, Riviera, Pacific Beach Dr, and the Bayside bike path. While there may be some traffic delays, the course has been designed so residents and businesses along the route will have access during the event.

## **Important Times:**

First Road Closures 5:30AM

Half Marathon / 5K Start Time: 7:15AM

Last Finisher: 11:30AM

Please review the enclosed course map and road closure/reopening times for more detailed information. Should you have any general questions or wish to learn more about the race, please feel free to visit our website:

## http://thrivehalfmarathon.com

If you have any road closure related questions or wish to learn more about the race, please feel free to contact us prior to race week at 619.996.9002 or contact@easydaysports.com.

Warm Regards,

Brian Ulery Event Director





Road Closed	Lane Closures	Closed From	Closed To	Time Closed	Time Open
	Southbound curb lane	Vacation Rd/			
Ingraham Ave South	(Center Lane Open)	Ski Beach	Riviera Dr.	6:30 AM	8:00am
	Northbound curb lane	Vacation Rd/			
Ingraham Ave North	(Center Lane Open)	Ski Beach	Crown Point Dr	5:30 AM	8:45am
	SB lane closed Residents				
Riviera Ave	can use NB lane.	Ingraham Ave	Moorland Dr	6:00am	8:15am
	Whole Road closed				
	(entrance road to Crown	Crown Point			
Corona Oriente Rd	Pt. Park)	Dr- south	Crown Point Dr- north	5:30 AM	9:00am
Crown Point Shores Lots	All Closed			5:30 AM	9:00am
	NB lane closed				
Crown Point Dr	SB lane open	Ingraham Ave	Pacific Beach Dr	6:00am	9:00am
	EB Lane closed				
Pacific Beach Dr	WB Lane open	Crown Point Dr	Bike Bridge N of Campland	6:00am	9:15am
	EB Lane closed for 200	PD Dr. Bike			
N Mission Bay Dr	meters	Bridge	Western De Anza Cove Lot	6:30am	9:30am
	WB curb lane closed				
Sea World Dr	Center lanes open	Sea World Exit	Sunset Cliffs Blvd	7:00am	10:45am
	EB curb lane closed	Quivera Dirt			
Quivera Way	2-way traffic still open	Lot	Ingraham Connector	7:00am	11:15am
Sunset Cliffs to Ingraham	Whole Road				
connector	Off ramp closed	Quivera Way	Ingraham Ave	7:00am	11:30am
		Ingraham ramp			
	SB curb lane closed	near Dana			
Ingraham Ave South	(Center lane open)	Landing	Vacation Rd	7:00am	11:45am
	Closed (access to hotel				
Vacation Rd /Paradise Pt	still open)	Ingraham Ave	Bike Path	7:30am	11:45am

## Impact by Area

**Crown Point Villas** – Access will remain open to the Crown Point Villas for entrance and exit. Expect minor delays. Police and traffic control will assist with impacted intersection. Primary impact is between 6:00am-8:30am.

**Campland by the Bay** – Access will remain open to Campland by the Bay for entrance and exit. Expect minor delays. Police and traffic control will assist with impacted intersection. Primary impact is between 6:00am-9:15am.

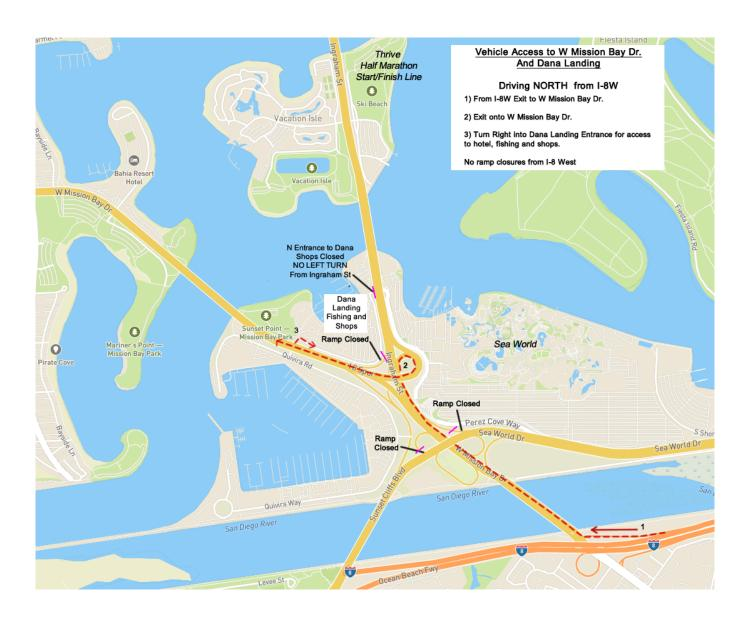
**San Diego Mission Bay Resort** – There will be no access issues, but expect heavier than usual traffic on the Bayshore bike path West of the property.

**W Mission Bay Dr. and Dana Landing Shops** – Access will be from NB Ingraham St to the W Mission Bay Dr. ramp. The easiest access is utilizing I-8 West. If traveling south bound on Ingraham St or west bound on Sea World Dr follow detour signs to get you to the W Mission Bay Drive ramp on north bound Ingraham St.



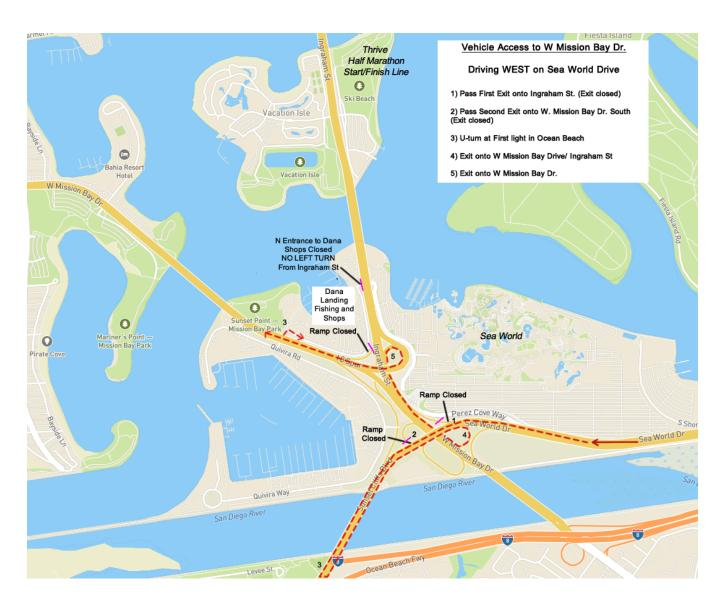


Driving Access to West Mission Bay Dr. and Dana Landing Shops -



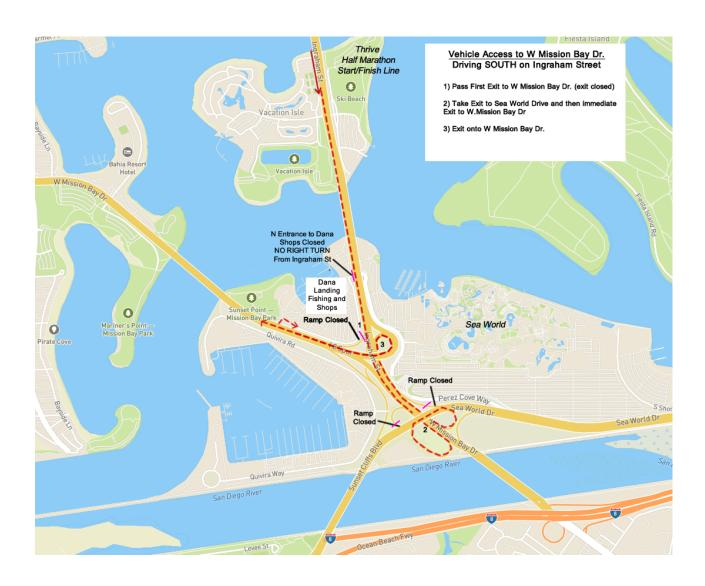
















## **Runner Course Maps**

